Alessandro Boulevard Corridor Implementation Project

- City of Moreno Valley

Proposal Summary

The City of Moreno Valley is proposing to use grant funds to begin implementation of the Alessandro Boulevard Corridor Demonstration Project that was completed by Raimi and Associates for the City of Moreno Valley through a grant from Southern California Association of Governments' Compass Blueprint program. The Alessandro Boulevard Corridor Demonstration Project explored opportunities for mixed use transit-oriented development along Alessandro Boulevard. Alessandro Boulevard is an important regional transportation link for Moreno Valley, tying the Riverside County Regional Medical Center via a rapid bus transit line to the future Moreno Valley/ March Field Metrolink Station, as well as the Civic Center, City of Riverside, Meridian Business Park and future March Life Care.

To assist the City in developing the Alessandro Boulevard area into a vibrant transit corridor, staff is proposing to use grant funds to:

- Create an overlay district for the Alessandro Boulevard corridors to identify areas suited for Mixed Use Districts (MUD1 and MUD2);
- Create requirements for selecting Mixed Use Districts (MUD1 and MUD2) sites;
- Create urban design strategies to intensify land uses;
- Rezone areas along Alessandro Boulevard to Residential 30 (R30) as identified in the draft General Plan Housing Element to broaden the community's housing options and affordability;
- Develop a set of specialized street section standards for the Alessandro Boulevard corridor to enhance transit, pedestrian and biking opportunities (Complete Streets);
- Identify nodes along the Alessandro Boulevard corridor suited for specialized street section standards;
- Create a prototype design for covered bus stops along the Alessandro Boulevard corridor;
- Amend the General Plan as needed to include new standards; and
- Identify next steps for guiding future implementation along the corridor.

Alessandro Boulevard Corridor Implementation Project

City of Moreno Valley

Compass Blueprint Strategy

In 2001, the Southern California Association of Governments (SCAG) started a regional visioning process that culminated in a strategy for regional growth that would accommodate the coming growth while providing for livability, mobility, prosperity, and sustainability. This strategy, called "Compass Blueprint" promotes a stronger link between region wide transportation and land use planning and encourages creative, forward-thinking and sustainable development solutions that fit local needs and support shared regional values. The strategy is broadly based on the following four key principles, which can be referred to as the "Compass Principles."

- Mobility Getting where we want to go
- Livability Creating positive communities
- Prosperity Long-term health for the region
- Sustainability Promoting efficient use of natural resources

The proposed "Alessandro Boulevard Corridor Implementation Project" promotes the Compass Principles by encouraging strategies to integrate transportation and community. This Project will explore opportunities for mixed use transit-oriented development along Alessandro Boulevard, an important regional transportation link for Moreno Valley. The City of Moreno Valley would like to promote the multi-modal use of Alessandro Boulevard as a way to reduce the impacts of transportation on the environment and to provide efficient access to jobs and services.

Alessandro Boulevard Corridor

The proposed study area includes Alessandro Boulevard from Meridian Parkway east to Nason Street and then south to Cactus Avenue. This route ties the Riverside County Hospital with the future Moreno Valley/ March Field Metrolink Station.

The proposed study area includes the land uses within a half-mile of the Alessandro Boulevard Corridor as well as the boulevard itself. The half-mile measurement was used as it is reasonable distance to expect pedestrians to walk to connect with mass transit. The spatial limits of the half-mile study area end at Cottonwood Avenue in the north and Cactus Avenue in the south.

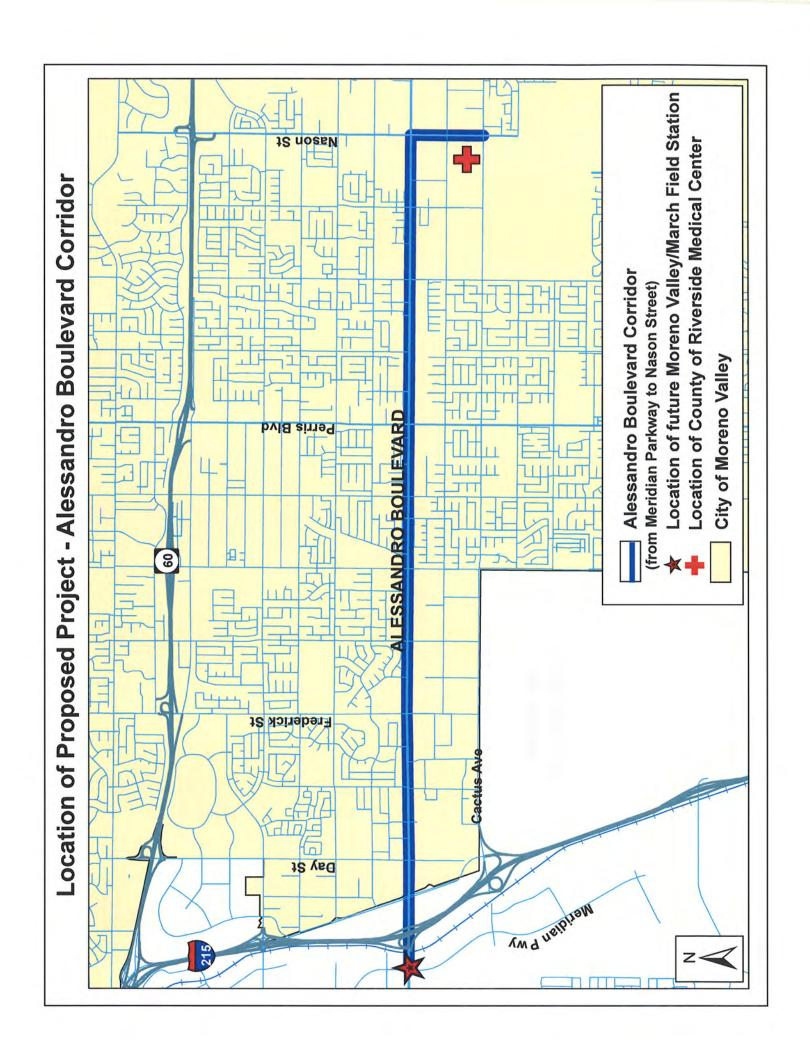
Included with the proposal are three maps:

- 1) Location of Proposed Project Alessandro Boulevard Corridor
- 2) Land Use within a Half Mile of the Alessandro Boulevard Corridor
- 3) Redevelopment Areas of Moreno Valley Alessandro Boulevard Corridor

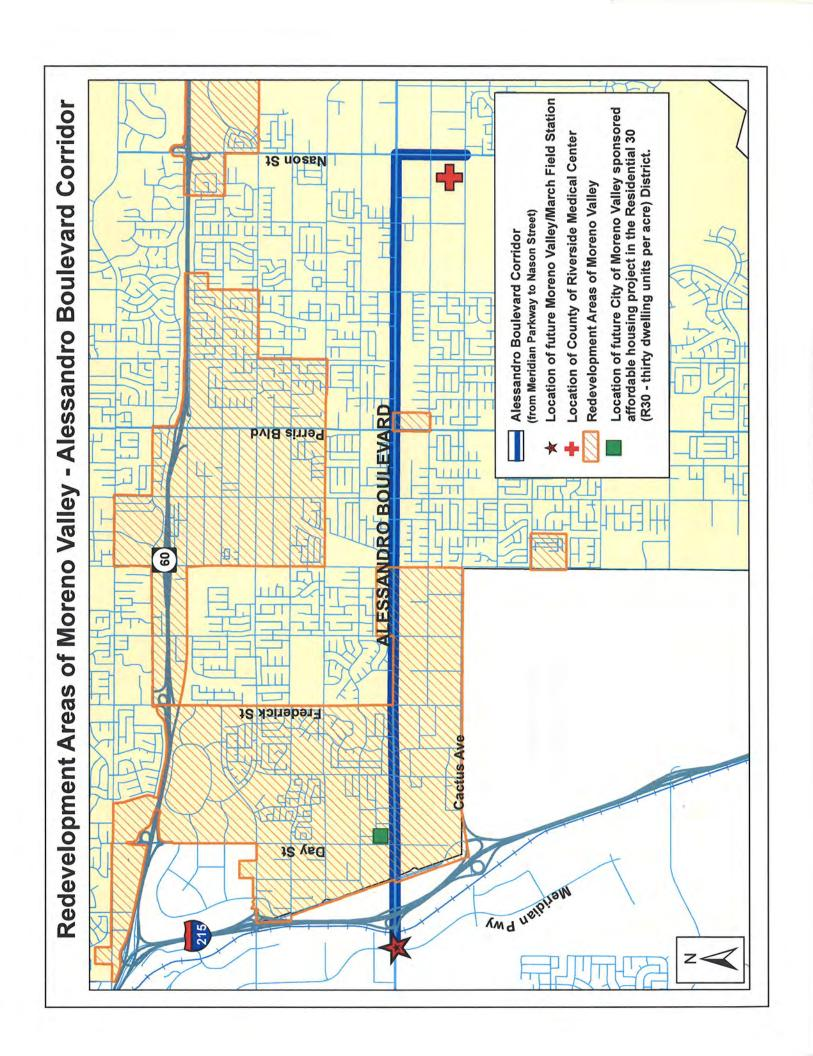
Project Timeline

Valley	
of Moreno	
Ĭ	
-	
tation P	
plemen	
dor Im	
I Corri	
Boulevard	
[lessandro]	
W ,	

Tiek I and Activities/Milestones	Adjustence Demonsible Date: Demons	Dronocod Ctont/End Dates	
Project Start Up			
Award/Kick-off Meeting	Planning sets up meeting with Transportation and Redevelopment to review approved application and discuss expectations.	Late January 2011 – February 2011	
Hire consultants a) Traffic Study for R30 b) Environmental (EIR) for R30 c) Street Design (cross-section) d) Mixed Use Overlay	Transportation Planning/Redevelopment Transportation/Planning Planning	February 2011	
Consultant completing reports a) Traffic Study for R30 b) Environmental (EIR) for R30 c) Street Design (cross-section) d) Mixed Use Overlay	Consultants	June 2011	
Reviewing Street Design - Staff	Transportation	June 2011	_
Reviewing Environmental (EIR) - Staff	Planning	July 2011	_
Land Use Change Elements		The second secon	
Picking specific sites for R30 Preparing staff report for R30	Planning	March 2011 November 2011	
Drafting of the Mixed Use Overlay	Planning	February 2011 – July 2011	
Public Meetings/Hearings			
Planning Commission Hearing – R30 Planning Commission Hearing – Mixed Use Overlay	Planning	December 2011	
City Council Hearing – R30 City Council Hearing – Mixed Use Overlay	Planning	February 2012	
Public Forum – Street Design	Planning/Transportation	September 2011	
Planning Commission Hearing - Street Design	Planning	December 2011	
City Council Hearing – Street Design	Planning	February 2012	
1 0 0 1 1 1 1 1 1 1 1 1 1 1 1 1 1 1 1 1			



Location of future Moreno Valley/March Field Station Residential 20 Residential 3 Residential 5 Residential 2 Mixed Use Location of County of Riverside Medical Center Land Use within a Half Mile of the Alessandro Boulevard Corridor (from Meridian Parkway to Nason Street) Land Use Classifications Residential/Office Residential 10 Residential 15 Open Space Alessandro Boulevard Corridor Public Hillside Residential Light Industrial **Business Park** Commercial JORO BOULEVA WA neibham






Western Riverside Council of Governments

County of Riverside • City of Banning • City of Beaumont • City of Calimesa • City of Canyon Lake • City of Corona • City of Hemet • City of Lake Elsinore City of Menifee • City of Moreno Valley • City of Murrieta • City of Norco • City of Perris • City of Riverside • City of San Jacinto • City of Temecula City of Wildomar • Eastern Municipal Water District • Western Municipal Water District

October 13, 2010

Peter Brandenburg Southern California Association of Governments (SCAG) 818 West 7th Street, 12th Floor Los Angeles, CA⁻ 90017



Subject:

Letter in Support of the Demonstration Project Application for Compass

Blueprint Planning Services for the City of Moreno Valley

Dear Mr. Brandenburg:

The Western Riverside Council of Governments is pleased to support the City of Moreno Valley in their submittal of a grant proposal to use grant funds to begin implementation of the Alessandro Boulevard Corridor Demonstration Project that was completed through a grant from Southern California Association of Governments' Compass Blueprint Program. The Alessandro Boulevard Corridor Demonstration Project explored opportunities for mixed use transit-oriented development along Alessandro Boulevard.

The proposed Alessandro Boulevard Corridor Implementation Project would direct the City of Moreno Valley in adopting land use plans and integrating strategies in order to transform the corridor into a sustainable and prosperous urban center. The project will include the creation of an overlay district for the Alessandro Boulevard corridors to identify areas suited for Multiple Use Districts (MUD1 and MUD2) and rezoning of areas suitable for high density residential use. It will also identify nodes along the Alessandro Boulevard corridor suited for specialized street section standards and the development of these standards. Lastly, it would amend the General Plan to include new land use and circulation standards.

Again, I am pleased to support the submission of this proposal of the Alessandro Boulevard Corridor Implementation Project application.

If you have any questions, please feel free to contact me at (951) 955-8303 or by e-mail at bishop@wrcog.cog.ca.us.

Sincerely,

Rick Bishop

Executive Director

With Bashing



Riverside County Transportation Commission

RECEIVED

October 12, 2010

CITY OF MORENO VALLEY

John Terell City of Moreno Valley Planning Department 14177 Frederick Street Moreno Valley, CA 92552

Subject:

Letter in Support of the Demonstration Project Application for Compass Blueprint Planning

Services for the City of Moreno Valley

Dear Mr. Terell:

The Riverside County Transportation Commission (Commission) supports the city of Moreno Valley's submittal of a grant proposal to begin implementation of the Alessandro Boulevard Corridor Demonstration Project as part of the Southern California Association of Governments' Compass Blueprint program.

The proposed Alessandro Boulevard Corridor Demonstration Project will enable the city of Moreno Valley to adopt land use plans and integrate strategies in order to transform the corridor into a sustainable and prosperous urban center. The Commission looks forward to working with the city on this effort to ensure its compatibility and effectiveness with the Commission's plans to extend Metrolink service along the Perris Valley Line and develop a train station at the March Air Reserve Base. The development of new transit service can provide an excellent opportunity for the city to consider General Plan amendments to include new land use and circulation standards that will further the city's efforts to comply with Senate Bill 375 requirements and offer additional housing and employment choices for local residents..

Again, the Commission supports the submission of this proposal, and wishes the city the best of success with the Alessandro Boulevard Corridor Demonstration Project application. Please contact me at (951) 787-7141 if you have any questions.

Sincerely,

Anne Mayer

Executive Director

MARCH JOINT POWERS AUTHORITY

October 21, 2010

Mr. Peter Brandenburg Southern California Association of Governments 818 West Seventh Street, 12th Floor Los Angeles, CA 90017-3435

Subject: Letter in Support of the Demonstration Project Application for Compass Blueprint Planning Services for the City of Moreno Valley

Dear Mr. Brandenburg:

The March JPA is pleased to support the City of Moreno Valley in their submittal of a grant application to obtain grant funds to begin the implementation of the Alessandro Boulevard Corridor Demonstration Project that was completed through a previous grant from Southern California Association of Governments' Compass Blueprint program. The Alessandro Boulevard Corridor Demonstration Project explored opportunities for mixed use transit-oriented development along Alessandro Boulevard.

The proposed Alessandro Boulevard Corridor Implementation Project would direct the City of Moreno Valley to adopt land use plans and integrate strategies that will transform the corridor into a sustainable and prosperous urban center. The project will include the creation of an overlay district for the Alessandro Boulevard corridors to identify areas suited for Multiple Use Districts (MUD1 and MUD2) and rezoning of areas suitable for high density residential use. The project will also identify nodes along the Alessandro Boulevard corridor suited for specialized street section standards and the development of these standards. Lastly, the General Plan will be amended to include new land use and circulation standards.

Again, I am pleased to support the submission of this proposal, and I urge your consideration of the Alessandro Boulevard Corridor Implementation Project application.

Sincerely,

Lori M. Stone Executive Director